









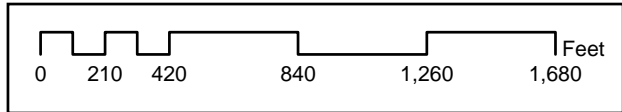
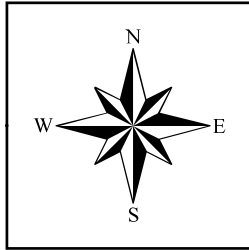


Town of Redington Shores LU-1: Existing Land Use Map

Legend

-  Municipal Boundaries
-  Submerged Lands
-  Commercial
-  Conservation/Preservation
-  Duplex/Triplex
-  Multifamily
-  Public/Semi-Public
-  Recreation/Open Space
-  Single-Family
-  Vacant



Prepared by
the Pinellas Planning Council
with data provided by the
Pinellas County Information
Systems Department and
the Town of Redington Shores
May 25, 2007

The data contained herein is offered "as is", with no claim or warranty as to its accuracy or completeness. The data is for reference only and should not be considered to be of survey precision. None of the information is official source documentation. While considerable effort is made to verify the information, due to its volume and highly dynamic nature, only the official source documents should be used where accuracy, completeness and currency are required.

